

WELCOME Why Are We Here?

The purpose of this meeting is to share information on the design alternative being recommended to advance to the National Environmental Policy Act (NEPA) process and preliminary design phase. As you learn more about this recommended alternative, you'll also be able to ask questions of the project team members and provide input by pointing your phone's camera on this code.











Project Purpose & Need (Draft)

Purpose Statement

The purpose of the Advancing Lincoln Avenue project is to provide safe, reliable, and efficient travel in the Lincoln Avenue corridor, including its interchange with I-25, while balancing regional mobility with existing and proposed local land use and property access. Improvements are needed to improve safety and operations, reduce traffic congestion, and enhance multimodal mobility and connectivity to integrate travel options for various Lincoln Avenue corridor users.

Need Statements

- Improve operations on Lincoln Avenue and through the I-25/ Lincoln Avenue interchange
 - The southbound I-25 to eastbound Lincoln Avenue movement is critical to operations as approximately 40% of users taking this exit want to continue east past the project area toward Parker
- Address existing and projected traffic congestion
 - Traffic through the interchange is projected to increase by more than 50% by 2050, pushing travel demand beyond the level that can be handled by existing infrastructure
- Enhance multimodal travel and connectivity
 - Existing multimodal connections and travel options across I-25 and to/from major destination points are lacking in the project area
- Improve safety
 - Pedestrian, bicycle, and vehicular safety are primary focuses of this project as traffic volumes and residential/employment growth are projected to increase significantly by 2050









Stakeholder Engagement

In addition to community feedback from the first public meeting, many agencies and organizations have been involved in helping us develop the options being presented at this meeting. Along with the City of Lone Tree, Douglas County and Denver South, those engaged thus far include, but are not limited to:

- Colorado Department of Transportation
- Coventry Development Corporation
- Denver Regional Council of Governments
- Federal Highway Administration
- Meridian Metro District
- Omni Park Metro District
- Rampart Range Metro District
- Regional Transportation District
- Town of Parker



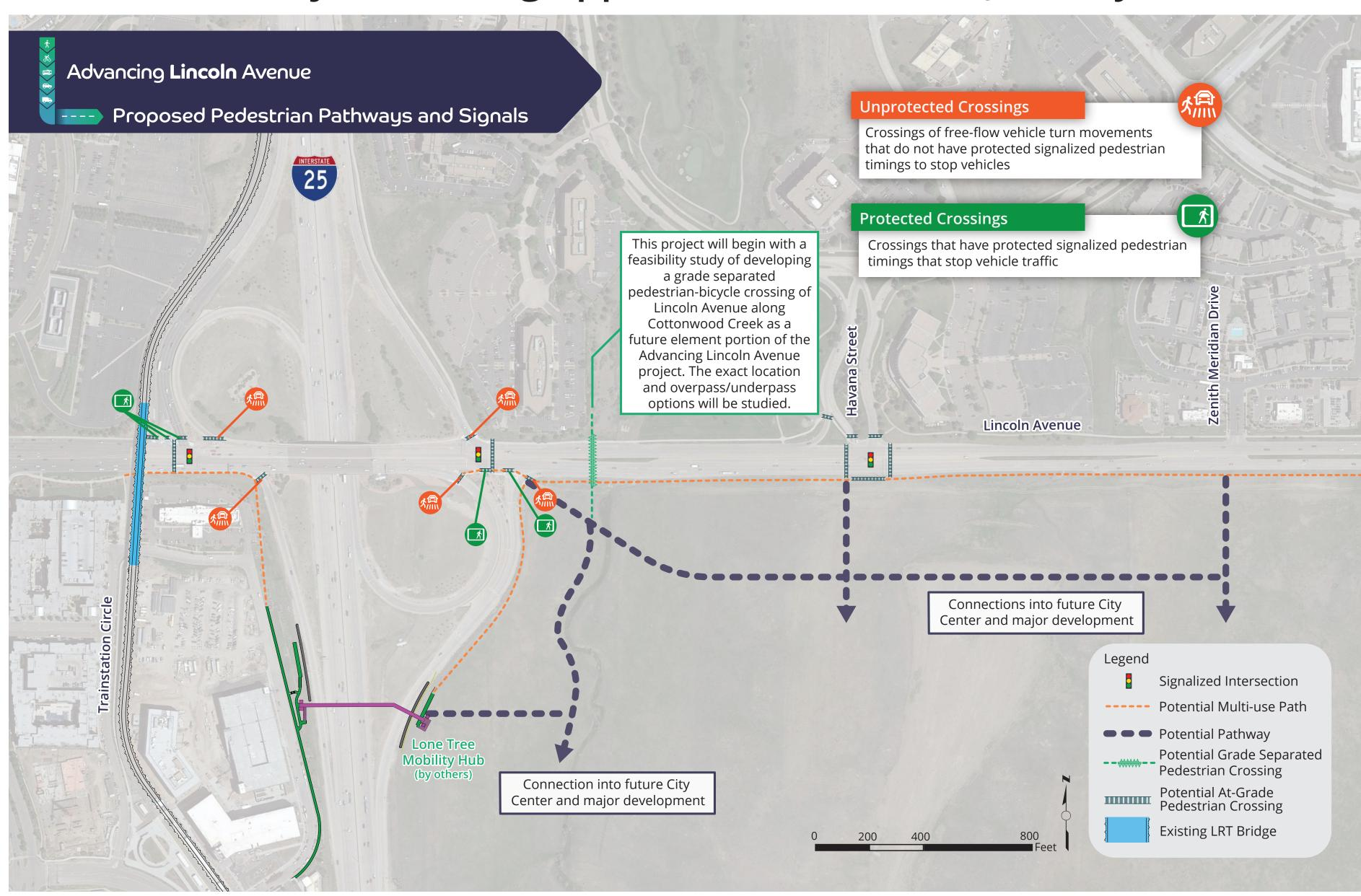






Early Action Item: Multimodal Implementation

TIP Project funding application submitted January 2023











Alternatives Screening Process

19 alternatives LEVEL 1 SCREENING Fatal Flaws LEVEL 2 SCREENING Qualitative and Quantitative Assessment 3 alternatives recommended to advance LEVEL 3 SCREENING Detailed Technical Evaluation and Traffic Modeling We are here

1 alternative recommended to advance to NEPA and Preliminary Design

AdvancingLincolnAvenue.com

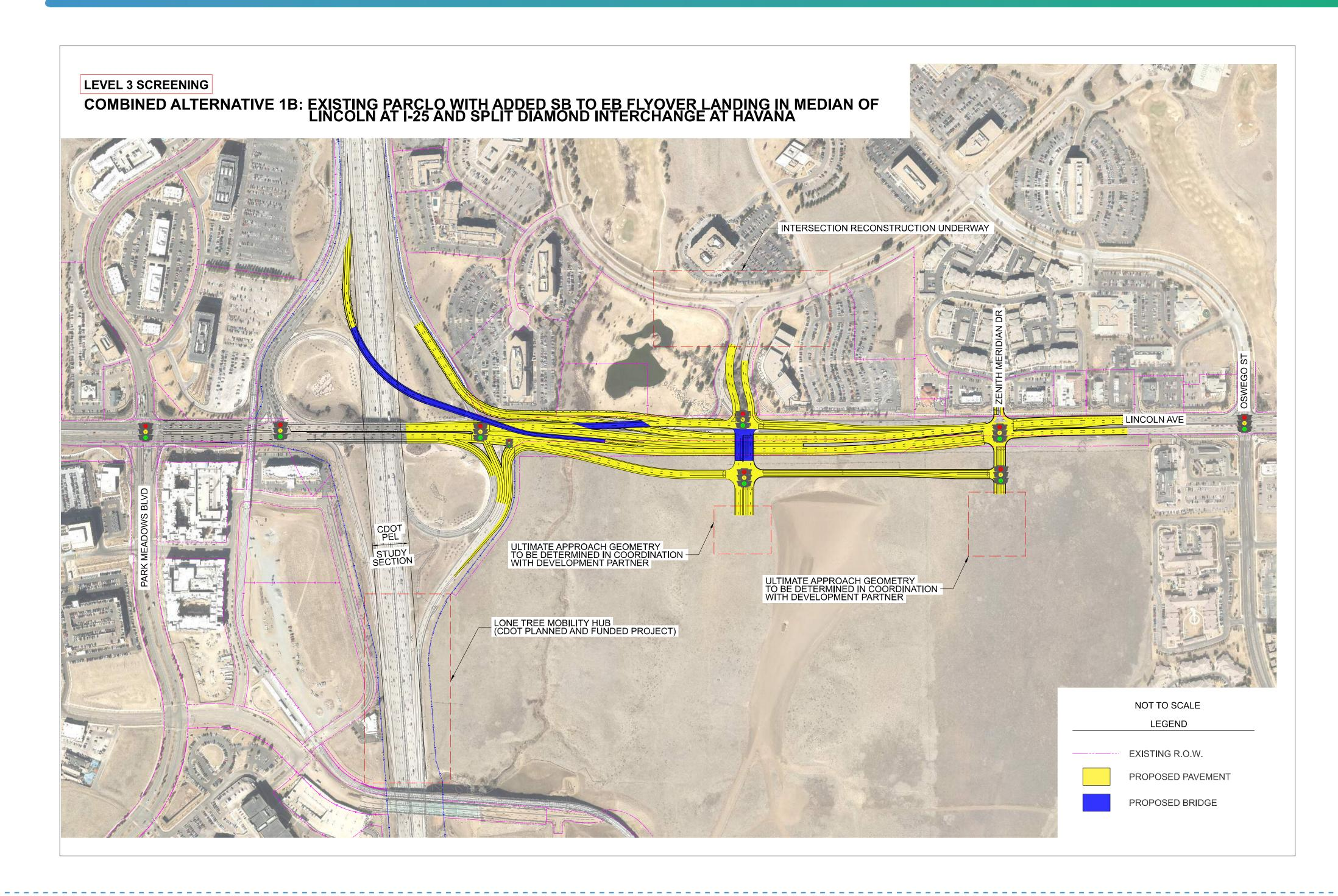








Alternative 1B



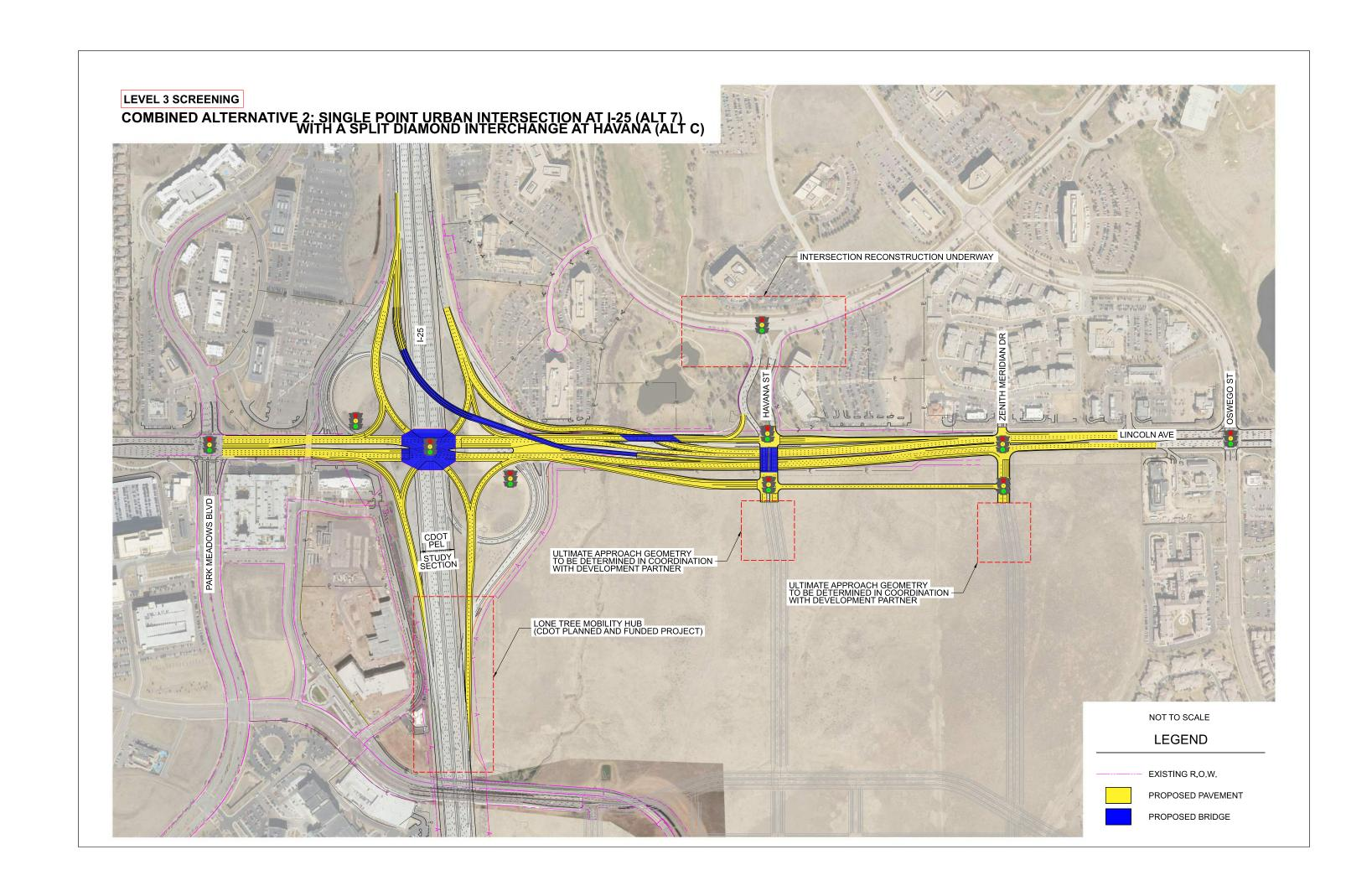


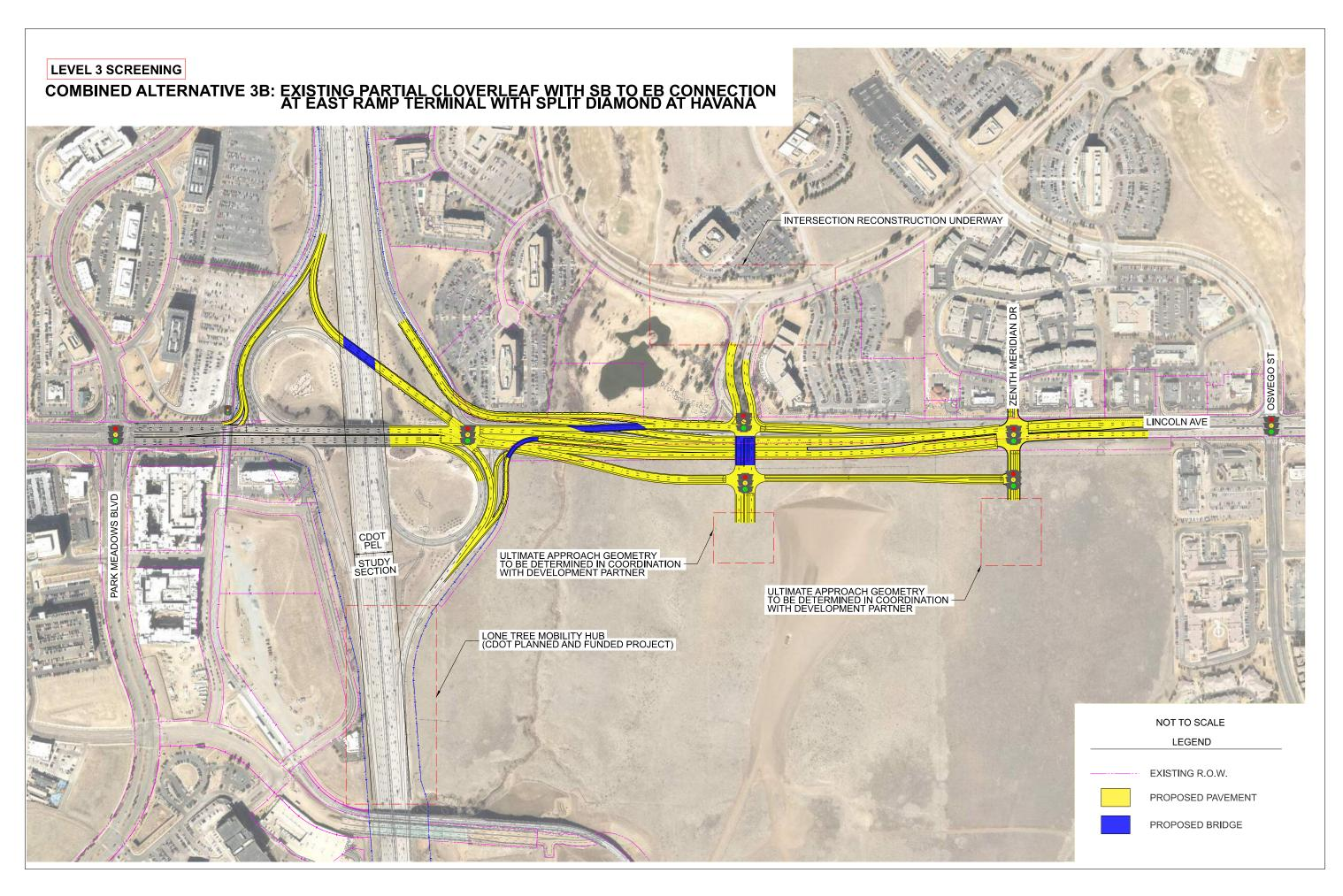






Alternatives 2B and 3B







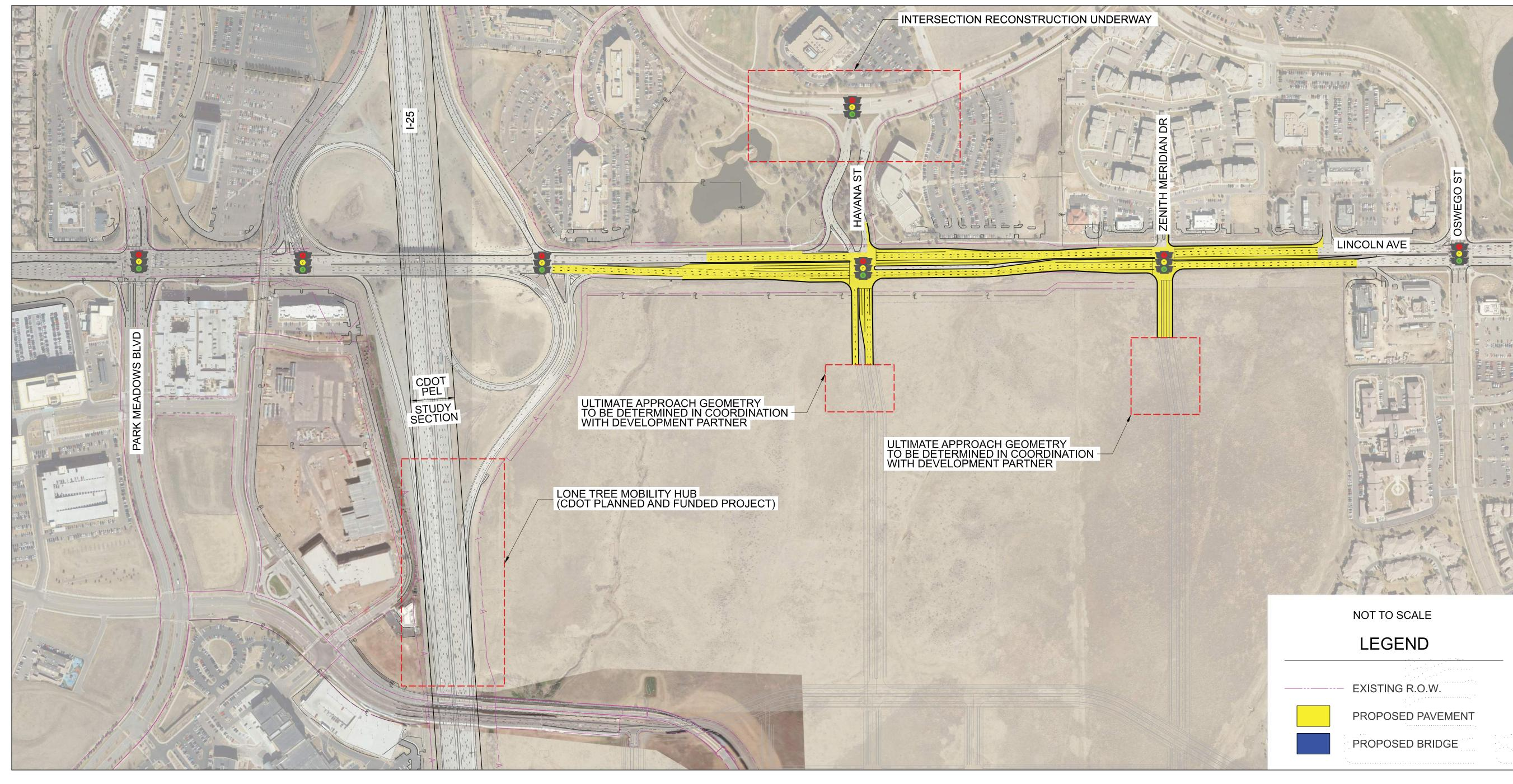








No Action – Existing PARCLO with Planned Improvements (Havana and Zenith)











Recommendation to Advance Alternative 1B

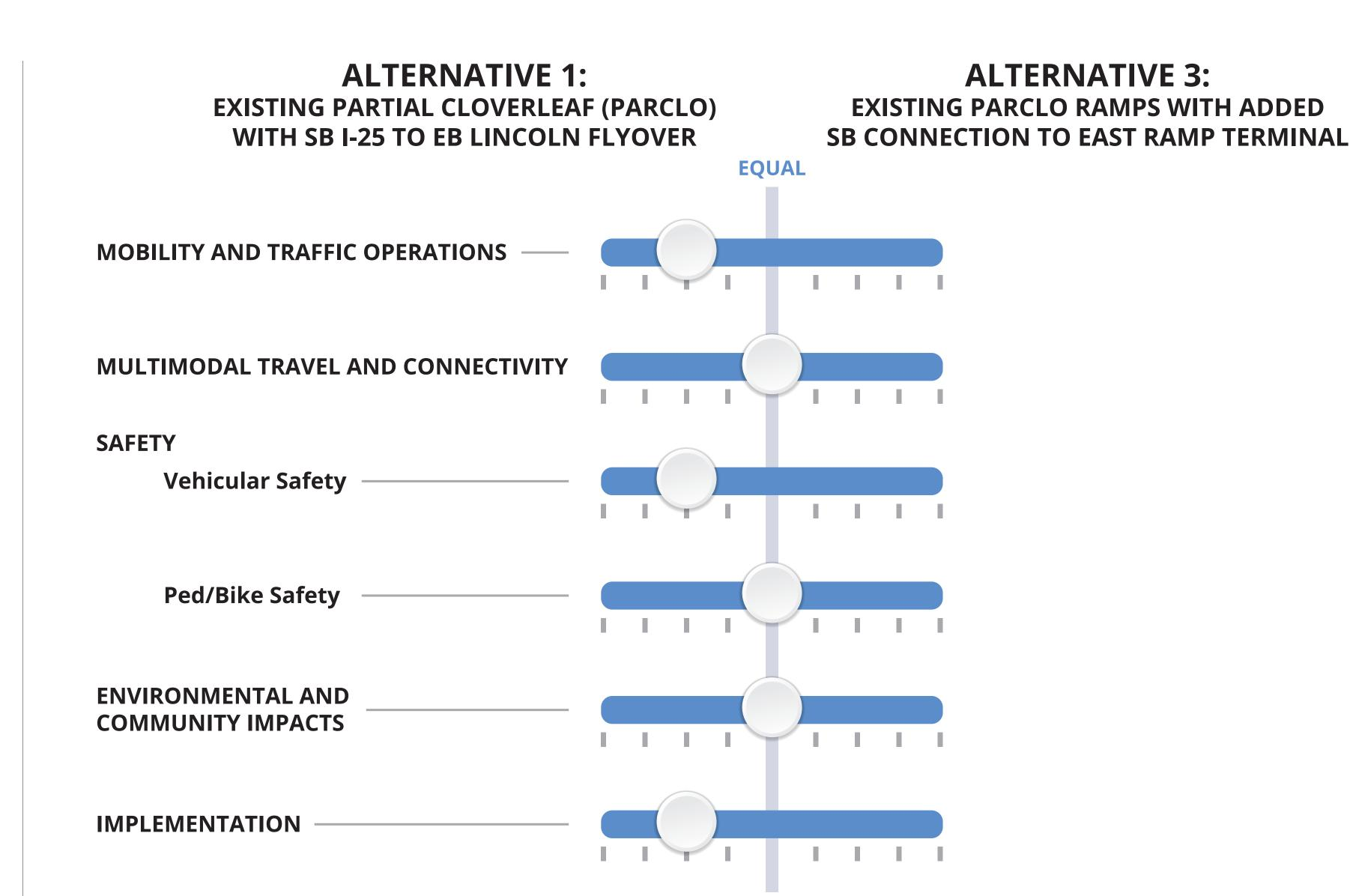
Alternative 1B best addresses Purpose and Need and balances regional mobility and local access.

Alternative 1 (PARCLO with Flyover at I-25):

- Provides higher capacity for high-volume
 SB I-25 to EB Lincoln traffic
- Can best accommodate additional future traffic volume
- Has more conventional geometry, better meets driver expectations, and is easier to construct than Alt 3

Alternative B (Split Diamond at Havana):

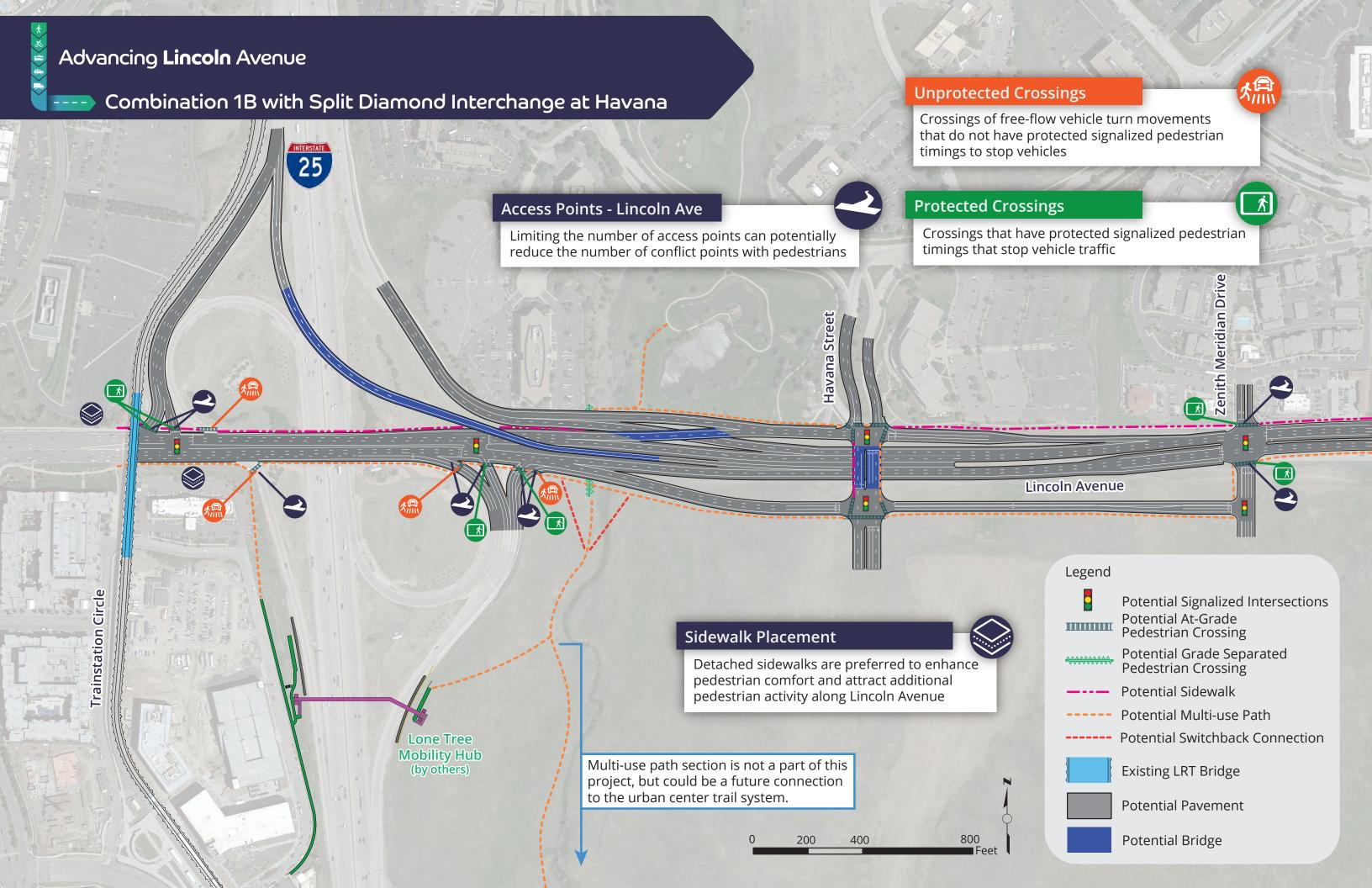
- No weaving on Lincoln between Havana and Zenith
- Provides full movement signalized intersection at Zenith
- Allows development potential between Lincoln and C/D road













Overview of Next Steps NEPA and Preliminary Design

NEPA Process

SPRING 2022 – 2023

- Develop plan for continuing public involvement and stakeholder engagement
- Confirm Purpose & Need and NEPA class of action
- Conduct environmental impacts / mitigation analysis
- Collaborate with design team to avoid/minimize impacts
- Develop funding and phasing plan
- Develop NEPA documentation
- Public and agency review and comments
- Response to comments and develop NEPA decision document

GOAL: Refine recommended alternative and complete required federal environmental review

MILESTONES

Preliminary Design

- Continue focus on multimodal connectivity and improvements in the corridor
- Continue stakeholder engagement throughout design
- Initiate Interstate Access Request (FHWA) and 1601 (CDOT) processes
- Advance design of Alternative 1B and explore design refinements to optimize performance
 - I-25 SB flyover
 - Existing I-25 SB off-ramp signalized intersection
 - Avoid/minimize impacts

 (environmental, right-of-way, etc.)
- Conduct utility and right-of-way investigation
- Develop signing plan
- Develop construction phasing plan
- Refine construction cost estimate
- Explore opportunities to implement sustainable practices









Project Schedule

	NOVEMBER 2021	JANUARY 2022	WINTER- SPRING 2022	SPRING- SUMMER 2022	FALL-WINTER 2022-2023	2023-2024	2024–2025	2026-2027
a	coping nd Public leeting	Purpose and Need Development	Level 1 "Fatal Flaw" Screening	Level 2 Alternatives Analysis	Level 3 Analysis, Recommended Alternative	NEPA and Preliminary Engineering	Final Design	Project Phased Implementation Begins (Pending Funding)

PUBLIC AND STAKEHOLDER INVOLVEMENT

PUBLIC AND STAKEHOLDER INVOLVEMENT

WE ARE HERE











How You Can Stay Engaged

- Website: visit AdvancingLincolnAvenue.com for project updates
- Email us: info@AdvancingLincolnAvenue.com
- Call us at the project hotline: 720-509-1020
- Public involvement will continue through the next phase of the project.
- Point your phone's camera on this code to access the feedback form on the project website.







